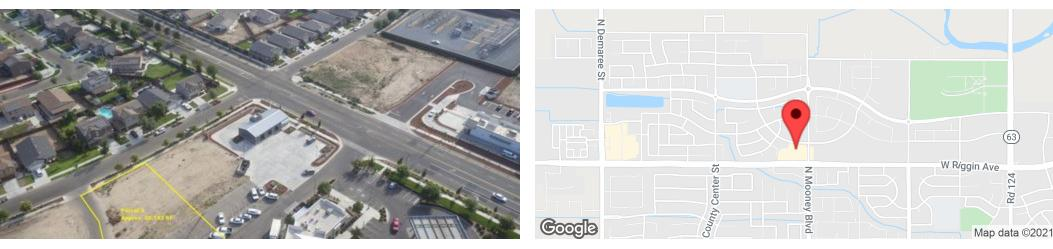
Executive Summary



SALE PRICE	\$250,000				
GALLITHOL	Q200,000	Located in the high demand are of northwest Vi office or retail business.	salia. 2 lots available for sale. Comme	rcial Mixed Use zoning	allows for either
OFFERING SUMMARY Lot Size: 0.46 Acres PROPERTY HIGHLIGHTS • Excellent NW Visalia Location					
Zoning	Commercial Mixed Use	Many new uses in immediate area (36 North, Starbucks)			
Zoning:	Commercial Mixed Use	DEMOGRAPHICS			
Price / SF:	\$12.48		1 MILE	3 MILES	5 MILES
		Total Households	1,350	17,180	40,602
APN:	078-350-052	Total Population	4,876	55,968	124,088
		Average HH Income	\$87,445	\$65,151	\$68,405
MARC GRIFFITHS					

559.625.2128 x12				
marc@zeebre.com				
CalDRE #01434697				

132 N Akers St Visalia, CA 93291-5121 559.625.2128 | zeebre.com



Additional Photos



MARC GRIFFITHS 559.625.2128 x12 marc@zeebre.com CalDRE #01434697

132 N Akers St Visalia, CA 93291-5121 559.625.2128 | zeebre.com



Additional Photos

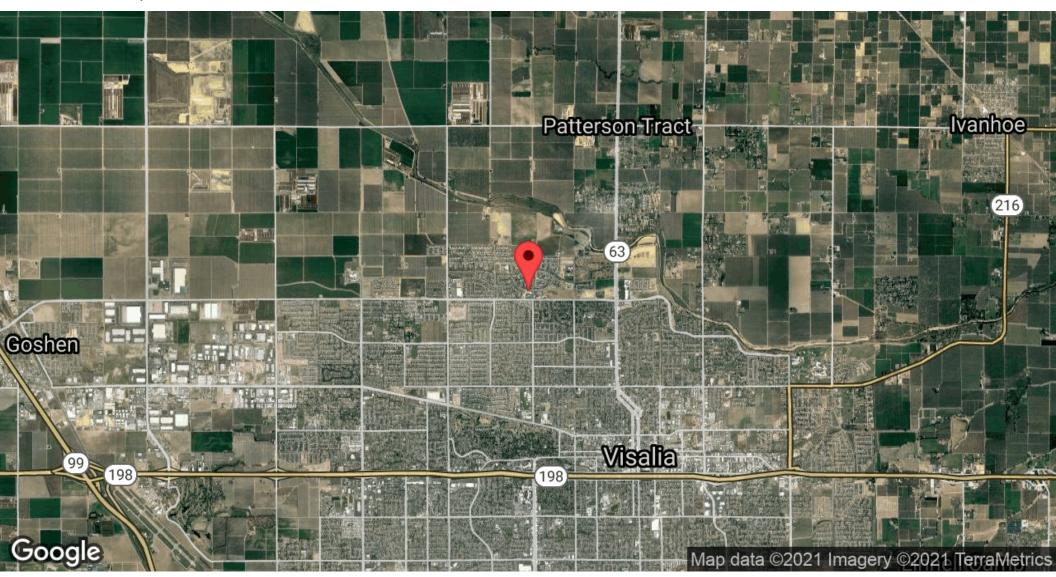


MARC GRIFFITHS 559.625.2128 x12 marc@zeebre.com CalDRE #01434697

132 N Akers St Visalia, CA 93291-5121 559.625.2128 | zeebre.com



Location Maps

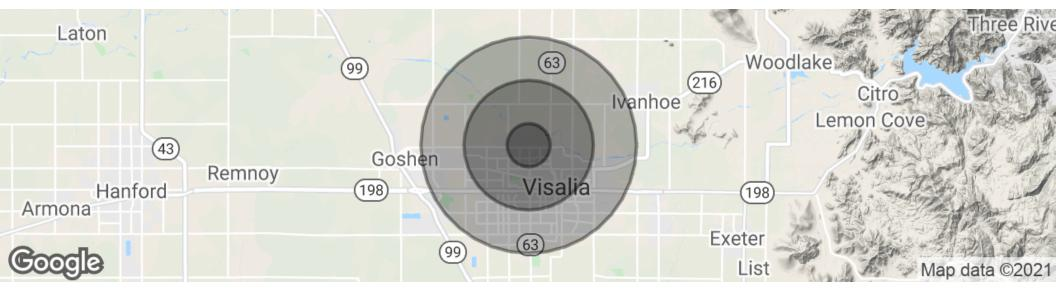


MARC GRIFFITHS 559.625.2128 x12 marc@zeebre.com CalDRE #01434697

132 N Akers St Visalia, CA 93291-5121 559.625.2128 | zeebre.com



Demographics Map & Report



POPULATION	1 MILE	3 MILES	5 MILES
Total population	4,876	55,968	124,088
Median age	28.0	29.9	31.8
Median age (Male)	28.2	29.3	31.2
Median age (Female)	28.1	31.0	33.2
HOUSEHOLDS & INCOME	1 MILE	3 MILES	5 MILES
Total households	1,350	17,180	40,602
# of persons per HH	3.6	3.3	3.1
Average HH income	\$87,445	\$65,151	\$68,405
Average house value	\$290,245	\$274,347	\$279,567

* Demographic data derived from 2010 US Census

MARC GRIFFITHS

559.625.2128 x12 marc@zeebre.com CaIDRE #01434697 132 N Akers St Visalia, CA 93291-5121 559.625.2128 | zeebre.com

